

Farmland Sales Specialists

Setting the trend for how Real Estate is sold in the Midwest. www.BarnesRealty.com

18156 Hwy 59 Mound City, MO 64470 (660) 442-3177

1711 Oregon Hiawatha, KS 66434 (785) 742-4580

1708 Prairie View Rd, Suite B Platte City, MO 64079 (816) 219-3010

230.32 Acres, Richardson County, NE

Take a look at this outstanding, 230.32 acres with lots of productive tillable ground highway 75 frontage and quite a bit of wildlife habitat, centrally located along the Whiskey, Run Creek!

LOCATION:

This tract is South of Auburn, NE about 12.5 miles and about 5.5 miles North of Dawson, NE on 639 Ave or Highway 75.

IMPROVEMENTS:

Please see attached FSA information

FSA INFORMATION:

Coming Soon!

TAXES/TAXABLE ACRES:

2022 taxes were \$6,375.62 on 230.32 taxable acres.

RENTAL STATUS:

Inquire with Agent

LISTING AGENT:

Jamie Barnes (660) 851-1125 or Jamie@BarnesRealty.com



Barnes Realty Company, as listing broker, will gladly and fully cooperate with most licensed real estate brokers to obtain a sale of the property on terms satisfactory to the current owners.

Setting the trend for how Real Estate is sold in the Midwest.

This information is thought to be accurate; however, it is subject to verification and no liability for error and omissions is assumed. Barnes Realty has made every effort to present accurate information on the property presented. Most of the information comes from outside sources: County/Government/Seller and human error can occur. It's the Buyer's responsibility to satisfy himself with the information presented and to determine the information to be true and accurate and the property to be suited for his intended use. The listing may be withdrawn with or without approval. The Seller further reserves the right to reject any and all offers.

All inquiries, inspections, appointments, and offers must be sent through: RICK BARNES, BROKER, BARNES REALTY COMPANY, 18156 HWY 59, MOUND CITY, MO 64470 PHONE NUMBER: 1-660-442-3177.

230.32 Acres, Richardson County, NE Aerial Photos





230.32 Acres, Richardson County, NE Aerial Photos

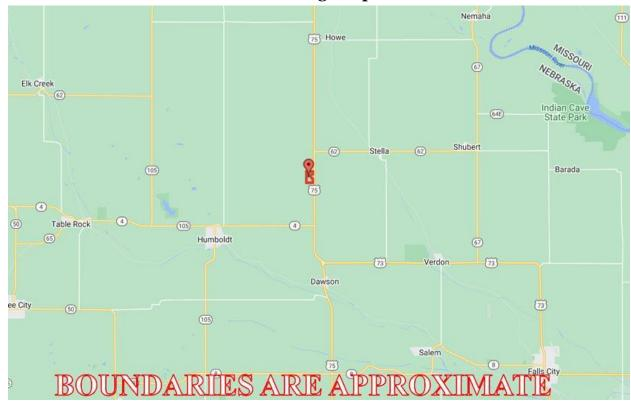




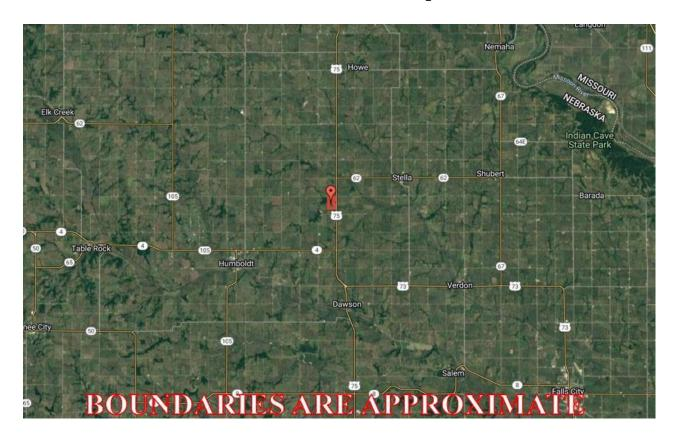
230.32 Acres, Richardson County, NE Google Aerial



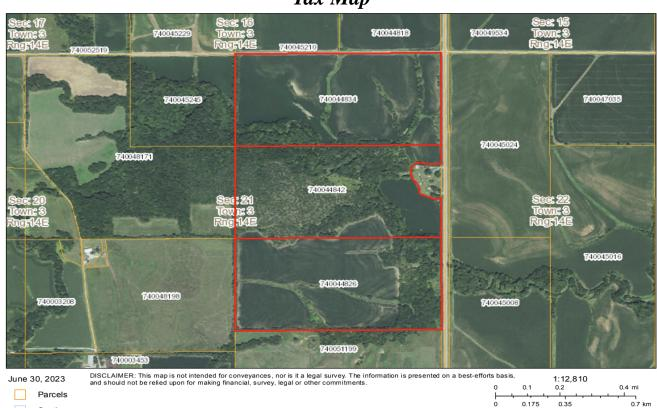
Driving Map



230.32 Acres, Richardson County, NE General Location Map

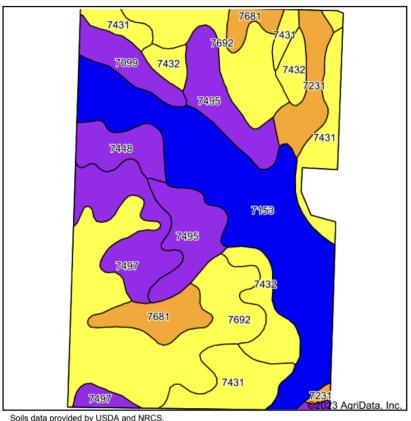


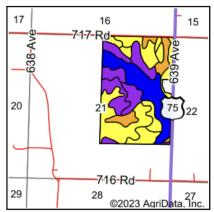
Tax Map



Sections

230.32 Acres, Richardson County, NE Soils Map





State: Nebraska County: Richardson Location: 21-3N-14E Township: Porter

230.32 Acres: Date: 6/30/2023





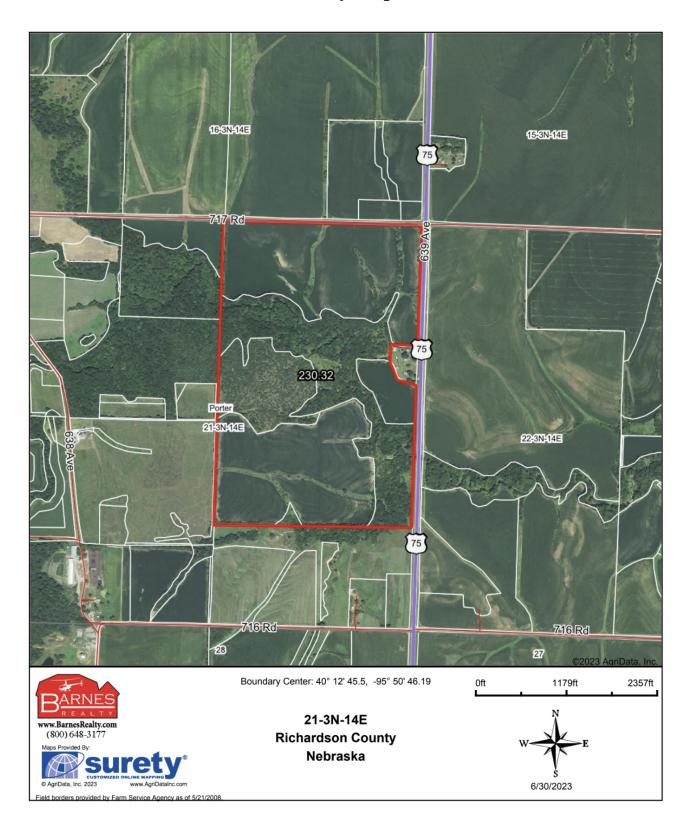


,	Soils data provided by USDA and NRC	S
---	-------------------------------------	---

Weighted Average					2.67	*_	3494.5	70.2	*n 65.1	*n 63.9	*n 56.8	*n 59.1
7099	Zook silty clay loam, occasionally flooded	7.49	3.3%		llw	llw	3100	60	67	45	31	67
7448	Morrill soils, 11 to 17 percent slopes	8.88	3.9%		Vle		3400	60	59	59	52	54
7231	Judson silt loam, 2 to 6 percent slopes	9.40	4.1%		lle		4224	79	79	79	64	70
7681	Wymore silty clay loam, 1 to 3 percent slopes	11.12	4.8%		lle	lle	3800	75	62	62	60	58
7432	Morrill soils, 6 to 11 percent slopes, severely eroded	14.53	6.3%		IVe	IVe	3400	68	57	57	49	47
7497	Pawnee and Malmo clay loams, 3 to 11 percent slopes, eroded	18.31	7.9%		IVe		3788	52	49	49	48	46
7495	Pawnee and Mayberry clay loams, 3 to 11 percent slopes, eroded	22.98	10.0%		IIIe	IVe	3748	60	48	46	45	43
7431	Morrill soils, 6 to 11 percent slopes, eroded	24.55	10.7%		Ille	IVe	3400	68	62	62	53	54
7153	Kennebec silt loam, rarely flooded	54.16	23.5%		lw		2975	83	89	88	73	83
7692	Wymore silty clay loam, 3 to 11 percent slopes, eroded	58.90	25.6%		Ille	Ille	3735	70	57	57	55	51
Code	Soil Description	Acres	Percent of field	SRPG Legend	Non-Irr Class *c	Irr Class *c	Range Production (lbs/acre/yr)	SRPG	*n NCCPI Overall	*n NCCPI Corn	*n NCCPI Small Grains	*n NCCPI Soybeans
Area	Symbol: NE147, Soil Area V	ersion:	21									

^{*}n: The aggregation method is "Weighted Average using all components"
*c: Using Capabilities Class Dominant Condition Aggregation Method
*- Irr Class weighted average cannot be calculated on the current soils data due to missing data.
Soils data provided by USDA and NRCS.

230.32 Acres, Richardson County, NE Surety Map



FSA Information Coming Soon!